

ROADS & TRANSPORTATION

Five-Year

Capital Improvement Program

VENTURA COUNTY ROADS & TRANSPORTATION CAPITAL PROJECTS FINANCING FIVE-YEAR PLAN 2024-2028

SOURCES OF FUNDING:	23/24	23/24			25/26*	26/27*	27/28*	TOTAL		
FEDERAL FUNDING	\$ 1,128,08 <u>0</u>	\$	2,817,582	<u>\$</u>	5,970,000	\$ 8,099,020	\$ 540,000	<u>\$</u>	18,554,682	
STATE FUNDING	\$ 3,829,550	\$	8,315,000	<u>\$</u>	17,005,300	\$12,344,500	\$ 4,250,000	<u>\$</u>	45,744,350	
LOCAL FUNDING	\$ 17,545,36 <u>1</u>	\$	22,993,318	<u>\$</u>	26,422,450	<u>\$17,502,280</u>	\$ 10,837,000	\$	95,300,409	
ANNUAL TOTAL:	\$ 22,502,991	\$	34,125,900	\$	49,397,750	\$37,945,800	\$ 15,627,000	\$	159,599,441	

FIVE YEAR TOTAL: \$159,599,441

FUNDING SOURCE TYPE:

FEDERAL - Active Transportation Program (ATP), Congestion Mitigation and Air Quality (CMAQ), Highway Bridge Program (HBP), Highway Safety Improvement Program (HSIP), and Highway Infrastructure Program (HIP).

STATE - Active Transportation Program (ATP), Highway Safety Improvement Program (HSIP-State), Rubberized Asphalt Concrete Program (RAC), State Coastal Conservancy (SCC), Transportation Development Act (TDA), and Wildlife Conservation Board (WCB).

LOCAL - Road Fund, SB1-Road Maintenance and Rehabilitation Account (RMRA), Traffic Impact Mitigation Fee (TIMF), Developer fees/ local funds, Assessment District Funds, and Assigned Program Mitigation Funds for Bike Lanes.

Notes:

^{*} FY 2024/25 thru 2027/28, is an estimate and is contingent on receiving Federal and State grant funding.

VENTURA COUNTY ROADS & TRANSPORTATION PLANNED CAPITAL PROJECTS FIVE-YEAR PLAN

FY 2023-24

	PROJECT	LOCATION & DESCRIPTION	EST. COST			
	Bridge Program	Various locations - Rehabilitation of bridges and structural improvements.	\$	796,900		
	Camino Cielo Bridge Replacement	Bridge replacement, slope protection and channel improvements.	\$	1,020,000		
	Drainage Improvements	Improving existing drainage facilities such as culverts and storm drain systems.	\$	1,800,000		
	El Rio Sidewalk Improvements	Construction of sidewalks and intersection improvements on various roads within the El Rio area.	\$	1,000,000		
**	Hueneme Road Widening - Phase I	Widening Hueneme Road from two lanes to four lanes - Environmental Services	\$	600,000		
	Las Posas at East Fifth Street Intersection Improvements	Intersection Improvements, bike lanes, right turn lane, drainage improvements, railroad crossing improvements and signal modifications.	\$	400,000		
	Lewis Road - Slope Protection	Armoring of the slope on the east side of Lewis Road, removal of existing down drains and appurtenant work.	\$	290,000		
	Moorpark Operations Yard Upgrade	Reconstruct the aging and deficient Moorpark Operations Yard facilities to meet current safety requirements.	\$	2,500,000		
**	Nonmotorized Transportation Program (Pedestrian & Bike Lane Projects)	Various locations - pedestrian and bicycle improvements.	\$	557,591		
	Pavement Resurfacing Program	Resurface various roads throughout the County in various thicknesses and treatments in order to strengthen, reclaim, modernize and extend the life of County roads.	\$	9,000,000		
**	Piru Pedestrian Improvements	Pedestrian improvements various locations in the Piru Area.	\$	200,000		

FY 2023-24

	PROJECT	LOCATION & DESCRIPTION	EST	. COST
*	Preliminary Engineering/Feasibility Studies	Various locations feasibility study in order to prepare and apply for Federal/State Grants.	\$	150,000
	Rose Avenue Bike Lanes (Central Ave to SR 118)	Construct Class II Bike Lanes on Rose Avenue from Central Avenue to SR 118.	\$	200,000
	Rose Avenue Bike Lanes (Collins St - Simon Wy)	Construct Class II Bike Lanes on Rose Avenue from Collins Street to Simon Way.	\$	200,000
	Santa Ana Road Slope Stabilization	Various locations along Santa Ana Road to mitigate for future damages as a result of fire and/or storm damage.	\$	25,000
*	Santa Clara Ave Widening (SMP Priority Rank # 3)	Oxnard City Limits to Highway 118 - Widen to 4 lanes (Feasibility Study).	\$	200,000
	Santa Rosa Bike Lanes and Pedestrian Improvements	Construction of bike lanes, relocation/removal of guardrail and rumble strips and appurtenant work on Santa Rosa Road from Yucca Drive to Moorpark Road.	\$ 1	,365,000
	Saticoy Pedestrian Improvements	Pedestrian improvements various locations in the Saticoy Area.	\$	225,000
	Systemic Countywide Signalized Intersection Improvements	Install Retroreflective Back-Plates to all signal heads and Advance Dilemma Zone Detection at all County maintained signalized intersections.	\$ 1	,150,000
**	Traffic Safety Improvement Program	Various locations - install or update traffic signals, intersection lane modification, and other safety improvements.	\$	648,500
	Ventura Avenue Pedestrian & Bike Lane Improvements	Pedestrian and bike lane improvements on Ventura Avenue from Crooked Palm Road to Los Cabos Lane.	\$	175,000
	(*) Design and/or Study Only.	TOTAL	\$ 22	,502,991
	(**) Partially contingent on availability of State/ Feder	al funding.		

PLANNED CAPITAL PROJECTS FIVE-YEAR PLAN VENTURA COUNTY ROADS & TRANSPORTATION PLANNED CAPITAL PROJECTS FIVE-YEAR PLAN

FY 2025-2028

	PROJECT	LOCATION & DESCRIPTION	EST. COST				
**	Bridge Program	Various locations - Rehabilitation of bridges and structural improvements.	\$	7,293,200			
	Bridge Road Bridge Rehabilitation County Bridge No. 442	Bridge Rehabilitation including bank slope protection, modification of lane geometry, upgrade to crash barriers & railings, and superstructure repairs including paint touch-up on the bridge structure.	\$	1,293,750			
**	Camino Cielo Bridge Replacement	Bridge replacement, slope protection and channel improvements.	\$	9,400,000			
*	Channel Islands Blvd Widening (SMP Priority Rank #7)	Widen Channel Island Boulevard to 4 lanes and construct bike lanes from Oxnard city limits to Rice Avenue to improve traffic and bicycle safety (Feasibility Study).	\$	150,000			
	Drainage Improvements	Improving existing drainage facilities such as culverts and storm drain systems.	\$	2,700,000			
	El Rio Sidewalk Improvements	Construction of sidewalks and intersection improvements on various roads within the El Rio area.	\$	5,150,000			
**	Guardrail Upgrades	Upgrade of guardrails at various locations.	\$	2,000,000			
**	Hueneme Road Widening - Phase I	Widening Hueneme Road from two lanes to four lanes - Environmental Services	\$	2,100,000			

FY 2025-2028

	PROJECT	LOCATION & DESCRIPTION	EST. COST			
	Las Posas at East Fifth Street Intersection Improvements	Intersection Improvements, bike lanes, right turn lane, drainage improvements, railroad crossing improvements and signal modifications.	\$ 3,900,000			
*	Las Posas Road Widening (SMP Priority Rank # 8)	Hueneme Road to Pleasant Valley Road - Widen to 4 lanes including bike lanes to improve traffic safety and bicycle safety (Feasibility Study).	\$ 200,000			
	Lewis Road - Slope Protection	Armoring of the slope on the east side of Lewis Road, removal of existing down drains and appurtenant work.	\$ 805,000			
	Moorpark Operations Yard Upgrade	Reconstruct the aging and deficient Moorpark Operations Yard facilities to meet current safety requirements.	\$ 18,500,000			
**	Nonmotorized Transportation Program (Pedestrian & Bike Lane Projects)	Various locations - pedestrian and bicycle improvements.	\$ 12,747,000			
*	Olivas Park Drive Widening (SMP Priority Rank # 9)	Widen Olivas Park Drive to 4 lanes from Telephone Road to Seaborg Drive to improve traffic safety. This is a multi- jurisdictional project (Feasibility Study).	\$ 200,000			
	Pavement Resurfacing Program	Resurface various roads throughout the County in various thicknesses and treatments in order to strengthen, reclaim, modernize and extend the life of County roads.	\$ 36,000,000			
**	Piru Pedestrian Improvements	Pedestrian improvements various locations in the Piru Area.	\$ 3,250,000			
*	Pleasant Valley Road Widening (SMP Priority Rank # 6)	Rice Avenue to Camarillo C/L - Widen to 4 lanes (Feasibility Study).	\$ 200,000			
*	Preliminary Engineering/Feasibility Studies	Various locations feasibility study in order to prepare and apply for Federal/State Grants.	\$ 400,000			

FY 2025-2028

	PROJECT	LOCATION & DESCRIPTION	EST. COST
**	Rose Avenue Bike Lanes (Central Ave to SR 118)	Construct Class II Bike Lanes on Rose Avenue from Central Avenue to SR 118.	\$ 3,437,500
	Rose Avenue Bike Lanes (Collins St - Simon Wy)	Construct Class II Bike Lanes on Rose Avenue from Collins Street to Simon Way.	\$ 3,437,500
**	Rumble Strip and Curve Warning Sign Project	Various locations throughout the County to improve safety.	\$ 10,287,800
	Santa Ana Road Slope Stabilization	Various locations along Santa Ana Road to mitigate for future damages as a result of fire and/or storm damage.	\$ 1,675,000
	Saticoy Pedestrian Improvements	Pedestrian improvements various locations in the Saticoy Area.	\$ 3,272,000
	Systemic Countywide Signalized Intersection Improvements	Install Retroreflective Back-Plates to all signal heads and Advance Dilemma Zone Detection at all County maintained signalized intersections.	\$ 5,000,000
**	Traffic Safety Improvement Program	Various locations - install or update traffic signals, intersection lane modification, and other safety improvements.	\$ 2,602,700
	Ventura Avenue Pedestrian & Bike Lane Improvements	Pedestrian and bike lane improvements on Ventura Avenue from Crooked Palm Road to Los Cabos Lane.	\$ 945,000
*	Victoria Avenue Widening (SMP Priority Rank # 5)	Gonzales Road to Olivas Park Drive (County Section: 247's/o river bridge to 119 s/o Olivas Park Drive) - Widen to 6 lanes (Feasibility Study).	\$ 150,000 \$137,096,450

^(*) Design and/or Study Only.

TOTAL \$137,096,450

^(**) Partially contingent on availability of State/ Federal funding.

ROADS & TRANSPORTATION

Project Name: <u>Bridge Program</u> Project No.: <u>Varies</u>

Supervisorial District: All Zone: Unincorporated Area: X City of:

LOCATION MAP

Project Name:	Location:	Anticipated Year of Completion
Bridge Deck Rehabilitation	Various Locations.	2027-28
Bridge Inspection Program (Local Bridges)	Inspection of local bridges not inspected by Caltrans, various locations	2024-28
Bridge Maintenance/ Rehabilitation - Countywide	Various Locations.	2024-28
Carne Road Bridge Replacement - Bridge #347	McNell Creek, 0.66 miles north of State Highway 150.	2024-25
Grand Avenue Bridge Replacement - Bridge #427	Jepson Wash, 0.88 miles north of Old Telegraph Road.	2024-25
Riverside Avenue Bridge Replacement - Bridge #406	Grimes Canyon Wash, 0.24 miles west of Chamberburg Road.	2025-26
Santa Paula Street Bridge Replacement - Bridge #403	Adams Barranca, 0.59 miles west of Peck Road.	2026-27

SCOPE OF WORK AND OBJECTIVE

Rehabilitate bridges throughout the County by various means, including replacements, minor structural improvements, and scour protection to extend their life and improve traffic safety.

ESTIMATED COST PER FISCAL YEAR												
Category	P	rev Yrs	2	2023-24		2024-25		2025-26	2026-27		2	2027-28
Design:	\$	107,000	\$	571,900	\$	275,000	\$	325,000	\$	150,000	\$	150,000
Right of Way:	\$	5,291	\$	-	\$	-	\$	-	\$	-	\$	-
Con. Eng/Insp.	\$	-	\$	25,000	\$	300,843	\$	225,000	\$	280,000	\$	80,000
Construction:	\$	-	\$	200,000	\$	105,000	\$	1,100,000	\$	1,600,000	\$	700,000
*Miscellaneous:												
Fiscal Year Total:	\$	112,291	\$	796,900	\$	2,683,200	\$	1,650,000	\$	2,030,000	\$	930,000
Total Estimated Cost:			\$								8	3,090,100

ENVIRONMENTAL REQUIREMENTS

Date

Cat. Ex. X Neg. Dec. X EIR/EIS Completed: Date Filed:

REMARKS

Projects funded by Highway Bridge Program (HBP - Federal Grant) and Road Fund.

ROADS & TRANSPORTATION

Project Name: Bridge Road Bridge Rehabilitation County Bridge No. 442 Project No.: 50562

Supervisorial District: 1 Zone: Unincorporated Area: X City of:

LOCATION MAP



SCOPE OF WORK AND OBJECTIVE

Bridge Rehabilitation including bank slope protection, modification of lane geometry, upgrade to crash barriers & railings, and superstructure repairs including paint touch-up on the bridge structure.

ESTIMATED COST PER FISCAL YEAR												
Category	Р	rev Yrs	20	23-24	20)24-25	2	025-26	20	26-27	20	27-28
Design:	\$	540,000	\$	-	\$	-	\$	-	\$	-	\$	1
Right of Way:	\$	17,056	\$	-	\$	-	\$	-	\$	-	\$	-
Con. Eng/Insp.	\$	-	\$	-	\$	-	\$	168,750	\$	-	\$	-
Construction:	\$	-	\$	-	\$	-	\$ 1	,125,000	\$	-	\$	-
*Miscellaneous:												
Fiscal Year Total:	\$	557,056	\$	=	\$	-	\$ 1	,293,750	\$	-	\$	-
Total Estimated Cost:			\$								1,2	93,750

ENVIRONMENTAL REQUIREMENTS

Date

Cat. Ex. X Neg. Dec. X EIR/EIS Completed: Date Filed:

REMARKS

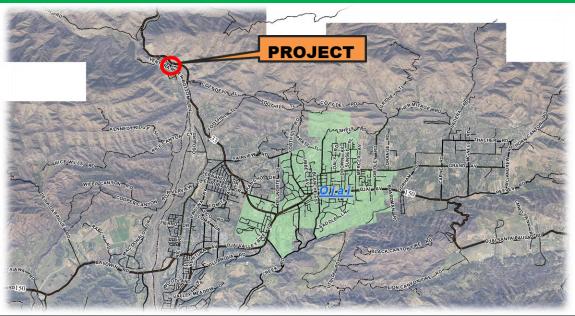
Project funded by Highway Bridge Program (HBP - Federal Grant) and Road Fund.

ROADS & TRANSPORTATION

Project Name: Camino Cielo Bridge Replacement Project No.: 50635/50636

Supervisorial District: 1 Zone: Unincorporated Area: X City of:

LOCATION MAP



SCOPE OF WORK AND OBJECTIVE

Bridge replacement, slope protection and channel improvements.

ESTIMATED COST PER FISCAL YEAR												
Category	Р	rev Yrs		2023-24	2	2024-25	2	025-2026	2026-27		20	27-28
Design:	\$	650,000	\$	1,020,000	\$	50,000	\$	-	\$	-	\$	-
Right of Way:	\$	-	\$	-	\$	150,000	\$	-	\$	-	\$	-
Con. Eng/Insp.	\$	-	\$	-	\$	-	\$	1,200,000	\$	-	\$	-
Construction:	\$	-	\$	-	\$	-	\$	8,000,000	\$	-	\$	-
*Miscellaneous:												
Fiscal Year Total:	\$	650,000	\$	1,020,000	\$	200,000	\$	9,200,000	\$	-	\$	-
Total Estimated Cost:			\$				•				10,4	20,000

ENVIRONMENTAL REQUIREMENTS

Date

Cat. Ex. Neg. Dec. EIR/EIS X Completed: Date Filed:

REMARKS

Project Funded by Road Fund and reimbursed by State Coastal Conservancy (SCC - State Grant) and Wildlife Conservation Board (WCB - State Grant).

ROADS & TRANSPORTATION

Project Name: Channel Islands Blvd Widening (SMP Priority Rank #7) Project No.: NA

Supervisorial District: 3 Zone: Unincorporated Area: X City of: Oxnard

LOCATION MAP



SCOPE OF WORK AND OBJECTIVE

Widen Channel Island Boulevard to 4 lanes and construct bike lanes from Oxnard city limits to Rice Avenue to improve traffic and bicycle safety (Feasibility Study).

ESTIMATED COST PER FISCAL YEAR												
Category	Pre	v Yrs	20	23-24	20	24-25	202	5-2026	2	2026-27	2	2027-28
Design:	\$	-	\$	-	\$	-	\$	-	\$	150,000	\$	-
Right of Way:			\$	-	\$	-	\$	-	\$	-	\$	-
Con. Eng/Insp.	\$	-	\$	-	\$	-	\$	-	\$	-	\$	-
Construction:	\$	-	\$	-	\$	-	\$	-	\$	-	\$	-
*Miscellaneous:												
Fiscal Year Total:	\$	-	\$	-	\$	-	\$	-	\$	150,000	\$	-
Total Estimated Cost:			\$		•							150,000

ENVIRONMENTAL REQUIREMENTS

Date

Cat. Ex. Neg. Dec. EIR/EIS X Completed: Date Filed:

REMARKS

Project Funded by Traffic Impact Mitigation Fee Program (TIMF).

ROADS & TRANSPORTATION

Project Name: Drainage Improvements Project No.: <u>Varies</u>

Supervisorial District: All Zone: Unincorporated Area: X City of:

LOCATION MAP

Project Name:	Location:	Anticipated Year of Completion
Countywide Drainage Study	Countywide study to evaluate areas with drainage deficiencies and identify improvements needed.	2024-25
Drainage Repairs/Replacement	Replacing and/or repairing failed culverts and storm drains.	2024-28
East Loop Drive - Storm Drain Reparis	Reconstruction of failed storm drain pipe along East Loop Drive between Mesa Drive and Alosta Drive.	2023-24
Storm Drain Condition Assessment Study	Study to assess condition of storm drain system within urban areas of the County.	2024-25

SCOPE OF WORK AND OBJECTIVE

Improving existing drainage facilities such as culverts and storm drain systems.

ESTIMATED COST PER FISCAL YEAR													
Category	P	rev Yrs		2023-24	2	2024-25		2025-26		2026-27	2	2027-28	
Design:	\$	150,000	\$	200,000	\$	250,000	\$	100,000	\$	100,000	\$	-	
Right of Way:	\$	1,120	\$	-	\$	-	\$	-	\$	-	\$	-	
Con. Eng/Insp.	\$	50,000	\$	200,000	\$	50,000	\$	100,000	\$	100,000	\$	-	
Construction:	\$	300,000	\$	1,400,000	\$	400,000	\$	800,000	\$	800,000	\$	-	
*Miscellaneous:													
Fiscal Year Total:	\$	501,120	\$	1,800,000	\$	700,000	\$	1,000,000	\$	1,000,000	\$	-	
Total Estimated Cost:			\$								4	,500,000	

ENVIRONMENTAL REQUIREMENTS

Date

Cat. Ex. X Neg. Dec. EIR/EIS Completed: Date Filed:

REMARKS

Projects funded by Road Fund.

ROADS & TRANSPORTATION

Project Name: El Rio Sidewalk Improvements Project No.: 50616

Supervisorial District: 3 Zone: Unincorporated Area: X City of:

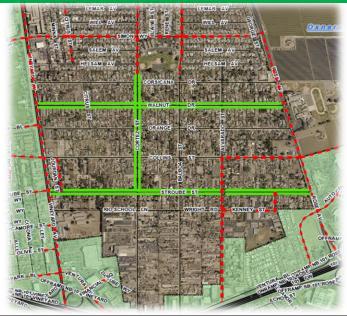
LOCATION MAP

LEGEND

STREETS WITH EXISTING SIDEWALKS

8

PROPOSED PROJECT LOCATION (NEW SIDEWALKS)



SCOPE OF WORK AND OBJECTIVE

Construction of sidewalks and intersection improvements on various roads within the El Rio area.

ESTIMATED COST PER FISCAL YEAR													
Category	Р	rev Yrs	7	2023-24		2024-25	202	5-2026	20	026-27	20	27-28	
Design:	\$	500,000	\$	250,000	\$	-	\$	-	\$	-	\$	-	
Right of Way:	\$	80,000	\$	200,000	\$	-	\$	-	\$	-	\$	-	
Con. Eng/Insp.	\$	-	\$	50,000	\$	450,000	\$	-	\$	-	\$	-	
Construction:	\$	-	\$	500,000	\$	4,700,000	\$	-	\$	-	\$	-	
*Miscellaneous:													
Fiscal Year Total:	\$	580,000	\$	1,000,000	\$	5,150,000	\$	-	\$	-	\$	-	
Total Estimated Cost:			\$						•		6,1	50,000	

ENVIRONMENTAL REQUIREMENTS

Date

Cat. Ex. X Neg. Dec. EIR/EIS Completed: Date Filed:

REMARKS

Project Funded by Active Transportation Program (ATP - State Grant) and Road Fund.

ROADS & TRANSPORTATION

Project Name: Guardrail Upgrades Project No.: NA

Supervisorial District: All Zone: Unincorporated Area: X City of



SCOPE OF WORK AND OBJECTIVE

Upgrade of guardrails at various locations.

ESTIMATED COST PER FISCAL YEAR													
Category	F	Prev Yrs	20	023-24	2	2024-25	20	25-2026	2	2026-27	2	2027-28	
Design:	\$	100,000	\$	-	\$	100,000	\$	-	\$	100,000	\$	-	
Right of Way:	\$	-	\$	-	\$	-	\$	-	\$	-	\$	-	
Con. Eng/Insp.	\$	100,000	\$	-	\$	-	\$	150,000	\$	-	\$	150,000	
Construction:	\$	1,000,000	\$	-	\$	-	\$	750,000	\$	-	\$	750,000	
*Miscellaneous:													
Fiscal Year Total:	\$	1,200,000	\$	-	\$	100,000	\$	900,000	\$	100,000	\$	900,000	
Total Estimated Cost:			\$								2	,000,000	

ENVIRONMENTAL REQUIREMENTS

Date

Cat. Ex. X Neg. Dec. EIR/EIS Completed: Date Filed:

REMARKS

Project Funded by Highway Safety Improvement Program (HSIP - State Grant).

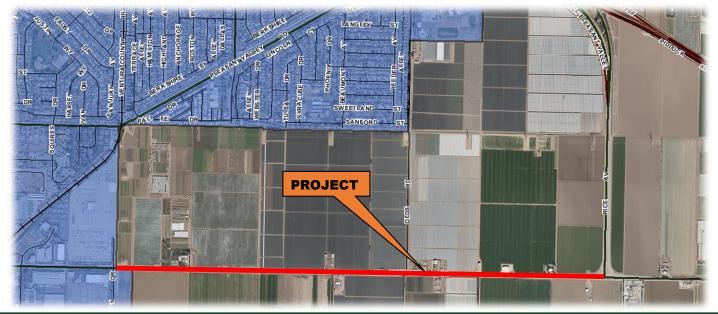
ROADS & TRANSPORTATION

Project Name: Project No.: 50629

Hueneme Road Widening - Phase I

Supervisorial District: 5 Zone: Unincorporated Area: X City of: Oxnard

LOCATION MAP



SCOPE OF WORK AND OBJECTIVE

Widening Hueneme Road from two lanes to four lanes - Environmental Services

ESTIMATED COST PER FISCAL YEAR													
Category	Р	rev Yrs	2	2023-24	2	2024-25	2	025-2026	2	2026-27	20	027-28	
Design:	\$	200,000	\$	600,000	\$	300,000	\$	400,000	\$	200,000	\$	-	
Right of Way:	\$	-	\$	-	\$	600,000	\$	600,000	\$	-	\$	-	
Con. Eng/Insp.	\$	-	\$	-	\$	-	\$	-	\$	-	\$	-	
Construction:	\$	-	\$	-	\$	-	\$	-	\$	-	\$	-	
*Miscellaneous:													
Fiscal Year Total:	\$	200,000	\$	600,000	\$	900,000	\$	1,000,000	\$	200,000	\$	-	
Total Estimated Cost:			\$								2,	700,000	

ENVIRONMENTAL REQUIREMENTS

Date

Cat. Ex. Neg. Dec. EIR/EIS X Completed: Date Filed:

REMARKS

Project Funded by Highway Infrastructure Program (HIP - Federal Grant) and Traffic Impact Mitigation Fee Program (TIMF).

ROADS & TRANSPORTATION

Project Name: Las Posas at East Fifth Street Intersection Improvements Project No.: 50564

Supervisorial District: 5 Zone: Unincorporated Area: X City of:

LOCATION MAP



SCOPE OF WORK AND OBJECTIVE

Intersection Improvements, bike lanes, right turn lane, drainage improvements, railroad crossing improvements and signal modifications.

ESTIMATED COST PER FISCAL YEAR													
Category	Р	rev Yrs	2	2023-24	2	2024-25	2	025-2026	2	026-27	20	27-28	
Design:	\$	308,000	\$	400,000	\$	200,000	\$	-	\$	-	\$	-	
Right of Way:	\$	9,159	\$	-	\$	250,000	\$	-	\$	-	\$	-	
Con. Eng/Insp.	\$	-	\$	-	\$	-	\$	450,000	\$	-	\$	-	
Construction:	\$	-	\$	-	\$	-	\$	3,000,000	\$	-	\$	-	
*Miscellaneous:													
Fiscal Year Total:	\$	317,159	\$	400,000	\$	450,000	\$	3,450,000	\$	-	\$	-	
Total Estimated Cost:			\$								4,3	00,000	

ENVIRONMENTAL REQUIREMENTS

Date

Cat. Ex. X Neg. Dec. EIR/EIS Completed: Date Filed:

REMARKS

Project Funded by Railway-Highway Crossings - Section 130 Program (State Grant).

ROADS & TRANSPORTATION

Project Name: Las Posas Road Widening (SMP Priority Rank # 8) Project No.: NA

Supervisorial District: 5 Zone: Unincorporated Area: X City of: Camarillo

LOCATION MAP



SCOPE OF WORK AND OBJECTIVE

Hueneme Road to Pleasant Valley Road - Widen to 4 lanes including bike lanes to improve traffic safety and bicycle safety (Feasibility Study).

ESTIMATED COST PER FISCAL YEAR													
Category	Pre	v Yrs	20	23-24	20	24-25	202	5-2026	20	26-27	2	2027-28	
Design:	\$	-	\$	-	\$	-	\$	-	\$	-	\$	200,000	
Right of Way:	\$	-	\$	-	\$	-	\$	-	\$	-	\$	-	
Con. Eng/Insp.	\$	-	\$	-	\$	-	\$	-	\$	-	\$	-	
Construction:	\$	-	\$	-	\$	-	\$	-	\$	-	\$	-	
*Miscellaneous:													
Fiscal Year Total:	\$	-	\$	-	\$	-	\$	-	\$	-	\$	200,000	
Total Estimated Cost:			\$		•		•		•		•	200,000	

ENVIRONMENTAL REQUIREMENTS

Date

Cat. Ex. Neg. Dec. EIR/EIS X Completed: Date Filed:

REMARKS

Project Funded by Traffic Impact Mitigation Fee Program (TIMF).

ROADS & TRANSPORTATION

Project Name: Lewis Road - Slope Protection Project No.: 50615

Supervisorial District: 5 Zone: Unincorporated Area: X City of:

LOCATION MAP



SCOPE OF WORK AND OBJECTIVE

Armoring of the slope on the east side of Lewis Road, removal of existing down drains and appurtenant work.

ESTIMATED COST PER FISCAL YEAR													
Category	Pi	rev Yrs	2	2023-24	2	2024-25	202	5-2026	20	26-27	20	27-28	
Design:	\$	70,000	\$	50,000	\$	-	\$	-	\$	-	\$	-	
Right of Way:	\$	3,152	\$	10,000	\$	-	\$	-	\$	-	\$	-	
Con. Eng/Insp.	\$	-	\$	30,000	\$	105,000	\$	-	\$	-	\$	-	
Construction:	\$	-	\$	200,000	\$	700,000	\$	-	\$	-	\$	-	
*Miscellaneous:													
Fiscal Year Total:	\$	73,152	\$	290,000	\$	805,000	\$	-	\$	-	\$	-	
Total Estimated Cost:			\$		•		•		•		1,0	95,000	

ENVIRONMENTAL REQUIREMENTS

Date

Cat. Ex. X Neg. Dec. EIR/EIS Completed: Date Filed:

REMARKS

Project Funded by Road Fund.

ROADS & TRANSPORTATION

Project Name: Moorpark Operations Yard Upgrade Project No.: P6T14407

Supervisorial District: 4 Zone: Unincorporated Area: X City of: Moorpark

LOCATION MAP



SCOPE OF WORK AND OBJECTIVE

Reconstruct the aging and deficient Moorpark Operations Yard facilities to meet current safety requirements.

ESTIMATED COST PER FISCAL YEAR													
Category	Pr	ev Yrs		2023-24		2024-25	202	5-2026	20	26-27	20	27-28	
Design:	\$	69,099	\$	2,500,000	\$	2,500,000	\$	-	\$	-	\$	-	
Right of Way:	\$	-	\$	-	\$	1,000,000	\$	-	\$	-	\$	-	
Con. Eng/Insp.	\$	-	\$	-	\$	-	\$ 1,	000,000	\$	-	\$	-	
Construction:	\$	-	\$	-	\$	-	\$14,	000,000	\$	-	\$	-	
*Miscellaneous:													
Fiscal Year Total:	\$	69,099	\$	2,500,000	\$	3,500,000	\$15,	000,000	\$	-	\$	-	
Total Estimated Cost:			\$		•						21,0	00,000	

ENVIRONMENTAL REQUIREMENTS

Date

Cat. Ex. X Neg. Dec. EIR/EIS Completed: Date Filed:

REMARKS

Design and Construction of the Moorpark Operations Yard Upgrade will be carried out jointly with PWA's Watershed Protection District and Roads & Transportation. Project Funded by Road Fund and other financing options.

ROADS & TRANSPORTATION

Project Name: Nonmotorized Transportation Program Project No.: Varies

(Pedestrian & Bike Lane Projects)

Supervisorial District: All Zone: Unincorporated Area: X City of:

LOCATION MAP

Anticipated Year of Project Name: Location: Completion Active Transportation Plan Countywide study to evaluate multi-modal needs in the 2025 County. Countywide Bike & Pedestrian Projected improvements based on ATP study. 2024-28 Improvements Norway Tract Sidewalks Sidewalk Repair in the Norway Tract Area 2024 Regional Bike Routes - Category B Various locations within the County to construct regional 2024-28

and C Bike Lanes bike routes.

Transit Improvements County Wide Bus stop improvements at various locations within the 2024-28

County.

SCOPE OF WORK AND OBJECTIVE

Various locations - pedestrian and bicycle improvements.

ESTIMATED COST PER FISCAL YEAR													
Category	Р	Prev Yrs		2023-24		2024-25		2025-26		2026-27		2027-28	
Design:	\$	87,409		367,591	\$	880,000	\$	420,000	\$	380,000	\$	330,000	
Right of Way:	\$	-	\$	-	\$	-	\$	-	\$	-	\$	-	
Con. Eng/Insp.	\$	10,000	\$	25,000	\$	15,000	\$	440,000	\$	405,000	\$	365,000	
Construction:	\$	60,000	\$	165,000	\$	105,000	\$	3,169,000	\$	3,311,000	\$	2,927,000	
*Miscellaneous:													
Fiscal Year Total:	\$	157,409	\$	557,591	\$	1,000,000	\$	4,029,000	\$	4,096,000	\$	3,622,000	
Total Estimated Cost:			\$								1	3,304,591	

ENVIRONMENTAL REQUIREMENTS

Date

Cat. Ex. X Neg. Dec. X EIR/EIS Completed: Date Filed:

REMARKS

Funded by Road Fund, Active Transportation Program (ATP - State Grant), Assigned Program Mitigation Funds for Bike Lanes, and Article 4-TDA.

ROADS & TRANSPORTATION

Project Name: Olivas Park Drive Widening (SMP Priority Rank # 9) Project No.: NA

Supervisorial District: 1 Zone: Unincorporated Area: X City of: Ventura

LOCATION MAP



SCOPE OF WORK AND OBJECTIVE

Widen Olivas Park Drive to 4 lanes from Telephone Road to Seaborg Drive to improve traffic safety. This is a multijurisdictional project (Feasibility Study).

ESTIMATED COST PER FISCAL YEAR													
Category	Pre	v Yrs	20	23-24	20	24-25	202	5-2026	20	26-27	2	2027-28	
Design:	\$	-	\$	-	\$	-	\$	-	\$	-	\$	200,000	
Right of Way:	\$	-	\$	-	\$	-	\$	-	\$	-	\$	-	
Con. Eng/Insp.	\$	-	\$	-	\$	-	\$	-	\$	-	\$	-	
Construction:	\$	-	\$	-	\$	-	\$	-	\$	-	\$	-	
*Miscellaneous:													
Fiscal Year Total:	\$	-	\$	-	\$	-	\$	-	\$	-	\$	200,000	
Total Estimated Cost:			\$		•		•		•			200,000	

ENVIRONMENTAL REQUIREMENTS

Date

Cat. Ex. Neg. Dec. EIR/EIS X Completed: Date Filed:

REMARKS

Project Funded by Traffic Impact Mitigation Fee Program (TIMF).

ROADS & TRANSPORTATION

Project Name: Pavement Resurfacing Program Project No.: <u>Varies</u>

Supervisorial District: All Zone: Unincorporated Area: X City of:

LOCATION MAP

Project Name:	Location:	Anticipated Year of Completion
Pavement Resurfacing - Priority 1	Various Roads.	2024
Pavement Resurfacing - Priority 2	Various Roads.	2025
Pavement Resurfacing - Priority 3	Various Roads.	2026
Pavement Resurfacing - Priority 4	Various Roads.	2027
Pavement Resurfacing - Priority 5	Various Roads.	2028

SCOPE OF WORK AND OBJECTIVE

Resurface various roads throughout the County in various thicknesses and treatments in order to strengthen, reclaim, modernize and extend the life of County roads.

ESTIMATED COST PER FISCAL YEAR													
Category	Prev Yrs		2023-24		2024-25	:	2025-26		2026-27		2027-28		
Design:		\$	150,000	\$	150,000	\$	150,000	\$	150,000	\$	150,000		
Right of Way:		\$	-	\$	-	\$	-	\$	-	\$	-		
Con. Eng/Insp.		\$	250,000	\$	250,000	\$	250,000	\$	250,000	\$	250,000		
Construction:		\$	8,600,000	\$	8,600,000	\$	8,600,000	\$	8,600,000	\$	8,600,000		
*Miscellaneous:													
Fiscal Year Total:		\$	9,000,000	\$	9,000,000	\$	9,000,000	\$	9,000,000	\$	9,000,000		
Total Estimated Cost:		\$				•					45,000,000		

ENVIRONMENTAL REQUIREMENTS

Date

Cat. Ex. X Neg. Dec. EIR/EIS Completed: Date Filed:

REMARKS

Funded by Road Fund, Rubberized Asphalt Concrete Program (RAC - State Grant), and SB1-Road Maintenance and Rehabilitation Account.

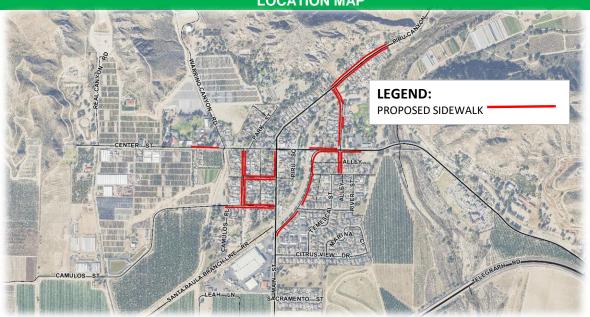


ROADS & TRANSPORTATION

Project Name: Piru Pedestrian Improvements Project No.: NA

Supervisorial District: 3 Zone: Unincorporated Area: X City of:

LOCATION MAP



SCOPE OF WORK AND OBJECTIVE

Pedestrian improvements various locations in the Piru Area.

ESTIMATED COST PER FISCAL YEAR												
Category	Prev	Prev Yrs		2023-24	2	2024-25	202	5-2026		2026-27	20	027-28
Design:	\$	-	\$	200,000	\$	390,000	\$	-	\$	-	\$	-
Right of Way:	\$	-	\$	-	\$	-	\$	-	\$	-	\$	-
Con. Eng/Insp.	\$	-	\$	-	\$	-	\$	-	\$	373,040	\$	-
Construction:	\$	-	\$	-	\$	-	\$	-	\$	2,486,960	\$	-
*Miscellaneous:												
Fiscal Year Total:	\$	-	\$	200,000	\$	390,000	\$	-	\$	2,860,000	\$	-
Total Estimated Cost:			\$				•				3,	450,000

ENVIRONMENTAL REQUIREMENTS

Date

Cat. Ex. X Neg. Dec. X EIR/EIS Completed: Date Filed:

REMARKS

Project Funded by Active Transportation Program (ATP - State Grant).

ROADS & TRANSPORTATION

Project Name: Pleasant Valley Road Widening (SMP Priority Rank # 6) Project No.: NA

Supervisorial District: 3,5 Zone: Unincorporated Area: X City of: Camarillo

LOCATION MAP



SCOPE OF WORK AND OBJECTIVE

Rice Avenue to Camarillo C/L - Widen to 4 lanes (Feasibility Study).

ESTIMATED COST PER FISCAL YEAR												
Category	Pre	Prev Yrs		23-24	20	24-25	202	25-26	2	2026-27	2	2027-28
Design:	\$	-	\$	-	\$	-	\$	-	\$	200,000	\$	-
Right of Way:	\$	-	\$	-	\$	-	\$	-	\$	-	\$	-
Con. Eng/Insp.	\$	-	\$	-	\$	-	\$	-	\$	-	\$	-
Construction:	\$	-	\$	-	\$	-	\$	-	\$	-	\$	-
*Miscellaneous:												
Fiscal Year Total:	\$	-	\$	-	\$	-	\$	-	\$	200,000	\$	-
Total Estimated Cost:			\$		•							200,000

ENVIRONMENTAL REQUIREMENTS

Date

Cat. Ex. Neg. Dec. EIR/EIS X Completed: Date Filed:

REMARKS

Project Funded by Traffic Impact Mitigation Fee Program (TIMF).

ROADS & TRANSPORTATION

Project Name: Preliminary Engineering/Feasibility Studies Project No.: NA

Supervisorial District: All Zone: Unincorporated Area: X City of:

San Buenaventura Santa Paula Santa Valley Camarillo Oxnard Port Hueneme Pacific Ocean

SCOPE OF WORK AND OBJECTIVE

Various locations feasibility study in order to prepare and apply for Federal/State Grants.

ESTIMATED COST PER FISCAL YEAR												
Category	Prev	Prev Yrs		2023-24	2	2024-25	2	2025-26	2	2026-27	2	2027-28
Design:	\$	-	\$	150,000	\$	100,000	\$	100,000	\$	100,000	\$	100,000
Right of Way:	\$	-	\$	-	\$	-	\$	-	\$	-	\$	-
Con. Eng/Insp.	\$	_	\$	_	\$	-	\$	-	\$	-	\$	-
Construction:	\$	-	\$	-	\$	-	\$	-	\$	-	\$	-
*Miscellaneous:												
Fiscal Year Total:	\$	_	\$	150,000	\$	100,000	\$	100,000	\$	100,000	\$	100,000
Total Estimated Cost:			\$									550,000

ENVIRONMENTAL REQUIREMENTS

Date

Cat. Ex. X Neg. Dec. EIR/EIS Completed: Date Filed:

REMARKS

Project Funded by Road Fund

ROADS & TRANSPORTATION

Project Name: Rose Avenue Bike Lanes (Collins St - Simon Wy) Project No.: 50621

Supervisorial District: 3 Zone: Unincorporated Area: X City of: Oxnard

LOCATION MAP



SCOPE OF WORK AND OBJECTIVE

Construct Class II Bike Lanes on Rose Avenue from Collins Street to Simon Way.

ESTIMATED COST PER FISCAL YEAR												
Category	Р	Prev Yrs		2023-24	2	2024-25	2	2025-26		2026-27	20	027-28
Design:	\$	120,000	\$	200,000	\$	100,000	\$	75,000	\$	-	\$	-
Right of Way:	\$	5,700	\$	-	\$	50,000	\$	50,000	\$	-	\$	-
Con. Eng/Insp.	\$	-	\$	-	\$	-	\$	-	\$	412,500	\$	-
Construction:	\$	-	\$	-	\$	-	\$	-	\$	2,750,000	\$	-
*Miscellaneous:												
Fiscal Year Total:	\$	125,700	\$	200,000	\$	150,000	\$	125,000	\$	3,162,500	\$	-
Total Estimated Cost:			\$								3,	637,500

ENVIRONMENTAL REQUIREMENTS

Date

Cat. Ex. X Neg. Dec. EIR/EIS Completed: Date Filed:

REMARKS

Funded by Road Fund and Assigned Program Mitigation Funds for Bike Lanes.

ROADS & TRANSPORTATION

Project Name: Rose Avenue Bike Lanes (Central Ave to SR 118) Project No.: 50623

Supervisorial District: 3 Zone: Unincorporated Area: X City of:

LOCATION MAP



SCOPE OF WORK AND OBJECTIVE

Construct Class II Bike Lanes on Rose Avenue from Central Avenue to SR 118.

ESTIMATED COST PER FISCAL YEAR												
Category	Р	Prev Yrs		2023-24	2	2024-25	2	2025-26		2026-27	20	027-28
Design:	\$	130,000	\$	200,000	\$	100,000	\$	75,000	\$	-	\$	-
Right of Way:	\$	6,000	\$	-	\$	50,000	\$	50,000	\$	-	\$	-
Con. Eng/Insp.	\$	-	\$	-	\$	-	\$	-	\$	412,500	\$	-
Construction:	\$	-	\$	-	\$	-	\$	-	\$	2,750,000	\$	-
*Miscellaneous:												
Fiscal Year Total:	\$	136,000	\$	200,000	\$	150,000	\$	125,000	\$	3,162,500	\$	-
Total Estimated Cost:			\$		•						3,	637,500

ENVIRONMENTAL REQUIREMENTS

Date

Cat. Ex. X Neg. Dec. EIR/EIS Completed: Date Filed:

REMARKS

Project Funded by Road and pursuing State Grant Funding for construction phase.

ROADS & TRANSPORTATION

Project Name: Rumble Strip and Curve Warning Sign Project Project No.: NA

Supervisorial District: All Zone: Unincorporated Area: X City of:



SCOPE OF WORK AND OBJECTIVE

Various locations throughout the County to improve safety.

ESTIMATED COST PER FISCAL YEAR												
Category	Pre	Prev Yrs		23-24	2	2024-25	2	2025-26	20	26-27	20	27-28
Design:	\$	-	\$	-	\$	700,000	\$	700,000	\$	-	\$	-
Right of Way:	\$	-	\$	-	\$	-	\$	-	\$	-	\$	-
Con. Eng/Insp.	\$	-	\$	-	\$	-	\$	-	\$	-	\$	-
Construction:	\$	-	\$	-	\$	-	\$	-	\$ 8,8	387,800	\$	-
*Miscellaneous:												
Fiscal Year Total:	\$	-	\$	-	\$	700,000	\$	700,000	\$ 8,8	387,800	\$	-
Total Estimated Cost:			\$		•				•		10,2	287,800

ENVIRONMENTAL REQUIREMENTS

Date

Cat. Ex. X Neg. Dec. EIR/EIS Completed: Date Filed:

REMARKS

Project Funded by Highway Safety Improvement Program (HSIP - Federal Grant)

ROADS & TRANSPORTATION

Project Name: Santa Ana Road Slope Stabilization Project No.: 50603

Supervisorial District: 1 Zone: Unincorporated Area: X City of:

LOCATION MAP



SCOPE OF WORK AND OBJECTIVE

Various locations along Santa Ana Road to mitigate for future damages as a result of fire and/or storm damage.

ESTIMATED COST PER FISCAL YEAR												
Category	Pr	Prev Yrs		2023-24		2024-25		2025-26	20	026-27	20	27-28
Design:	\$	40,000	\$	25,000	\$	25,000	\$	-	\$	-	\$	-
Right of Way:	\$	2,242	\$	-	\$	-	\$	-	\$	-	\$	-
Con. Eng/Insp.	\$	-	\$	-	\$	100,000	\$	150,000	\$	-	\$	-
Construction:	\$	-	\$	-	\$	400,000	\$	1,000,000	\$	-	\$	-
*Miscellaneous:												
Fiscal Year Total:	\$	42,242	\$	25,000	\$	525,000	\$	1,150,000	\$	-	\$	-
Total Estimated Cost:			\$								1,7	700,000

ENVIRONMENTAL REQUIREMENTS

Date

Cat. Ex. X Neg. Dec. EIR/EIS Completed: Date Filed:

REMARKS

Project funded by Road Fund, to be reimbursed by settlement funds received from Southern California Edison.

ROADS & TRANSPORTATION

Project Name: Santa Clara Ave Widening (SMP Priority Rank # 3) Project No.: NA

Supervisorial District: 3 Zone: Unincorporated Area: X City of: Oxnard

LOCATION MAP



SCOPE OF WORK AND OBJECTIVE

Oxnard City Limits to Highway 118 - Widen to 4 lanes (Feasibility Study).

ESTIMATED COST PER FISCAL YEAR												
Category	Pre	Prev Yrs		2023-24	20	24-25	202	25-26	202	26-27	20	27-28
Design:	\$	-	\$	200,000	\$	-	\$	-	\$	-	\$	-
Right of Way:	\$	-	\$	-	\$	-	\$	-	\$	-	\$	-
Con. Eng/Insp.	\$	-	\$	-	\$	-	\$	-	\$	-	\$	-
Construction:	\$	-	\$	-	\$	-	\$	-	\$	-	\$	-
*Miscellaneous:												
Fiscal Year Total:	\$	-	\$	200,000	\$	-	\$	-	\$	-	\$	-
Total Estimated Cost:			\$		•				•		2	200,000

ENVIRONMENTAL REQUIREMENTS

Date

Cat. Ex. Neg. Dec. EIR/EIS X Completed: Date Filed:

REMARKS

Project Funded by Traffic Impact Mitigation Fee Program (TIMF)

ROADS & TRANSPORTATION

Project Name: Santa Rosa Bike Lanes and Pedestrian Improvements Project No.: 50622

Supervisorial District: 2 Zone: Unincorporated Area: X City of: Thousand Oaks

LOCATION MAP



SCOPE OF WORK AND OBJECTIVE

Construction of bike lanes, relocation/removal of guardrail and rumble strips and appurtenant work on Santa Rosa Road from Yucca Drive to Moorpark Road.

ESTIMATED COST PER FISCAL YEAR												
Category	F	Prev Yrs		2023-24	2	024-25	20	25-26	20	26-27		2027-28
Design:	\$	100,000	\$	100,000	\$	-	\$	-	\$	-	\$	-
Right of Way:	\$	500	\$	-	\$	-	\$	-	\$	-	\$	-
Con. Eng/Insp.	\$	-	\$	165,000	\$	-	\$	-	\$	-	\$	-
Construction:	\$	-	\$	1,100,000	\$	-	\$	-	\$	-	\$	-
*Miscellaneous:												
Fiscal Year Total:	\$	100,500	\$	1,365,000	\$	-	\$	-	\$	-	\$	-
Total Estimated Cost:			\$				•		•		•	1,365,000

ENVIRONMENTAL REQUIREMENTS

Date

Cat. Ex. X Neg. Dec. EIR/EIS Completed: Date Filed:

REMARKS

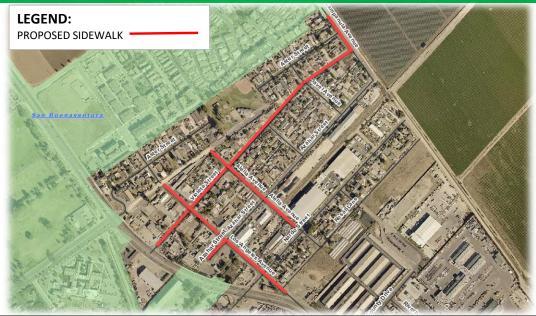
Project Funded by Road Fund and Active Transportation Program (ATP - State Grant).

ROADS & TRANSPORTATION

Project Name: Saticoy Pedestrian Improvements Project No.: NA

Supervisorial District: 1 Zone: Unincorporated Area: X City of: Ventura

LOCATION MAP



SCOPE OF WORK AND OBJECTIVE

Pedestrian improvements various locations in the Saticoy Area.

ESTIMATED COST PER FISCAL YEAR											
Category	Pre	Prev Yrs		2023-24	2	2024-25	2	025-26		2026-27	2027-28
Design:	\$	-	\$	225,000	\$	400,000	\$	-	\$	-	\$ -
Right of Way:	\$	-	\$	-	\$	-	\$	-	\$	-	\$ -
Con. Eng/Insp.	\$	_	\$	-	\$	-	\$	-	\$	374,610	\$ -
Construction:	\$	_	\$	-	\$	-	\$	-	\$	2,497,390	\$ -
*Miscellaneous:											
Fiscal Year Total:	\$	-	\$	225,000	\$	400,000	\$	-	\$	2,872,000	\$ -
Total Estimated Cost:			\$		•		•		•		3,497,000

ENVIRONMENTAL REQUIREMENTS

Date

Cat. Ex. X Neg. Dec. EIR/EIS Completed: Date Filed:

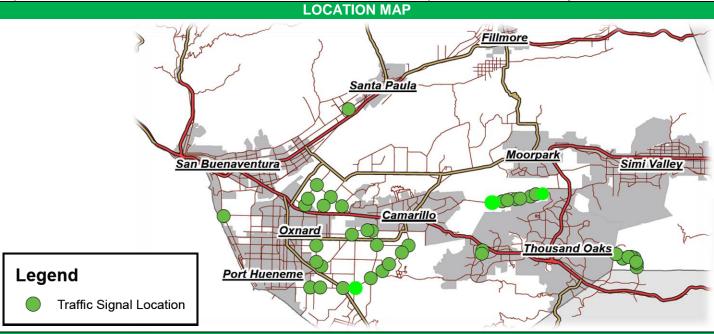
REMARKS

Project Funded by Active Transportation Program (ATP - State Grant).

ROADS & TRANSPORTATION

Project Name: Systemic Countywide Signalized Intersection Improvements Project No.: 50617

Supervisorial District: All Zone: Unincorporated Area: X City of:



SCOPE OF WORK AND OBJECTIVE

Install Retroreflective Back-Plates to all signal heads and Advance Dilemma Zone Detection at all County maintained signalized intersections.

ESTIMATED COST PER FISCAL YEAR												
Category	Р	Prev Yrs		2023-24		2024-25	20	25-26	20	26-27	20	27-28
Design:	\$	220,000	\$	400,000	\$	=	\$	-	\$	-	\$	-
Right of Way:	\$	8,250	\$	-	\$	-	\$	-	\$	-	\$	-
Con. Eng/Insp.	\$	-	\$	50,000	\$	700,000	\$	-	\$	-	\$	-
Construction:	\$	-	\$	700,000	\$	4,300,000	\$	-	\$	-	\$	-
*Miscellaneous:												
Fiscal Year Total:	\$	228,250	\$	1,150,000	\$	5,000,000	\$	-	\$	-	\$	-
Total Estimated Cost:			\$						•		6,1	50,000

ENVIRONMENTAL REQUIREMENTS

Date

Cat. Ex. X Neg. Dec. EIR/EIS Completed: Date Filed:

REMARKS

Project Funded by Highway Safety Improvement Program (HSIP - State Grant)

ROADS & TRANSPORTATION

Project Name: Traffic Safety Improvement Program Project No.: <u>Varies</u>

Supervisorial District: All Zone: Unincorporated Area: X City of:

LOCATION MAP

Project Name:	Location:	Anticipated Year of
Central Avenue @ Santa Clara Avenue Traffic Signal Improvements	Replace signal poles to install protected left turn signals for Central Avenue and include other intersection enhancements to improve safety.	<u>Completion</u> 2025
Laguna Road (Corner Turn)	Install high friction surface treatment, solar-powered curve signs, and refresh traffic stripes	2024
Local Roadway Safety Plan Update	Update the existing Local Roadway Safety Plan completed in 2021 to validate/determine high incidence areas and confirm/identify corrective treatments to decrease future collisions on County roads and intersections.	2026
Kanan Road Signal Improvements	Adaptive signal control software & hardware, detector loops and other equipment for adaptive signal control.	2026
Pedestrian Crossing Enhancements (Countywide)	Installation of rectangular rapid flashing beacon and other pedestrian improvements at various locations throughout the County.	2024-25
Rose Avenue @ SR 118 Intersection Improvements	Construction of dual left turn lanes on Rose Avenue @ SR 118.	2028
Santa Rosa Road Traffic Signal System Upgrade	Santa Rosa Road from Hill Canyon Road to Moorpark Road. Upgrading hardware and software for all the traffic signalized locations. (To be included into the HSIP Cycle 10 project as non-participating funds).	2024
Telegraph Rd @ Briggs Rd Traffic Signal Improvements	Replace signal poles to install protected left turn signals for Telephone Rd and include other intersection enhancements to improve safety.	2025

SCOPE OF WORK AND OBJECTIVE

Various locations - install or update traffic signals, intersection lane modification, and other safety improvements.

ESTIMATED COST PER FISCAL YEAR												
Category	Р	Prev Yrs		2023-24		2024-25	2	2025-26	2	2026-27	2027-28	
Design:	\$	188,000	\$	15,000	\$	145,000	\$	125,000	\$	100,000	\$	75,000
Right of Way:	\$	10,139	\$	=	\$	-	\$	-	\$	25,000	\$	-
Con. Eng/Insp.	\$	-	\$	62,500	\$	120,000	\$	50,000	\$	-	\$	50,000
Construction:	\$	-	\$	571,000	\$	1,012,700	\$	350,000	\$	-	\$	550,000
*Miscellaneous:												
Fiscal Year Total:	\$	198,139	\$	648,500	\$	1,277,700	\$	525,000	\$	125,000	\$	675,000
Total Estimated Cost:			\$									3,251,200

ENVIRONMENTAL REQUIREMENTS

Cat. Ex. X Neg. Dec. X EIR/EIS Completed: Date Filed:

REMARKS

Projects funded by Road Fund, Traffic Impact Mitigation Fee Program (TIMF), Assessment District - Santa Rosa Road, and Highway Safety Improvement Program (HSIP - State & Federal Grant).

ROADS & TRANSPORTATION

Project Name: Ventura Avenue Pedestrian & Bike Lane Improvements Project No.: 50574

Supervisorial District: 1 Zone: Unincorporated Area: X City of:

LOCATION MAP



SCOPE OF WORK AND OBJECTIVE

Pedestrian and bike lane improvements on Ventura Avenue from Crooked Palm Road to Los Cabos Lane.

ESTIMATED COST PER FISCAL YEAR												
Category	Р	Prev Yrs		2023-24		2024-25		2025-26		2026-27		27-28
Design:	\$	200,000	\$	100,000	\$	25,000	\$	-	\$	-	\$	-
Right of Way:	\$	5,297	\$	75,000	\$	-	\$	-	\$	-	\$	-
Con. Eng/Insp.	\$	-	\$	-	\$	120,000	\$	-	\$	-	\$	-
Construction:	\$	-	\$	-	\$	800,000	\$	-	\$	-	\$	-
*Miscellaneous:												
Fiscal Year Total:	\$	205,297	\$	175,000	\$	945,000	\$	-	\$	-	\$	-
Total Estimated Cost:			\$		•		•				1,1	20,000

ENVIRONMENTAL REQUIREMENTS

Date

Cat. Ex. X Neg. Dec. EIR/EIS Completed: Date Filed:

REMARKS

Project Funded by Congestion Mitigation and Air Quality Program (CMAQ - Federal Grant)

ROADS & TRANSPORTATION

Project Name: Victoria Avenue Widening (SMP Priority Rank # 5) Project No.: NA

Supervisorial District: 1 Zone: Unincorporated Area: X City of: Ventura, Oxnard

LOCATION MAP



SCOPE OF WORK AND OBJECTIVE

Gonzales Road to Olivas Park Drive (County Section: 247's/o river bridge to 119 s/o Olivas Park Drive) - Widen to 6 lanes (Feasibility Study).

ESTIMATED COST PER FISCAL YEAR												
Category	Pre	Prev Yrs		2023-24		2024-25		2025-26		2026-27		27-28
Design:	\$	-	\$	-	\$	-	\$	150,000	\$	-	\$	-
Right of Way:	\$	-	\$	-	\$	-	\$	-	\$	-	\$	-
Con. Eng/Insp.	\$	-	\$	-	\$	-	\$	-	\$	-	\$	-
Construction:	\$	-	\$	-	\$	-	\$	-	\$	-	\$	-
*Miscellaneous:												
Fiscal Year Total:	\$	-	\$	-	\$	-	\$	150,000	\$	-	\$	-
Total Estimated Cost:			\$		•				•		1	150,000

ENVIRONMENTAL REQUIREMENTS

Date

Cat. Ex. Neg. Dec. EIR/EIS X Completed: Date Filed:

REMARKS

Project Funded by Traffic Impact Mitigation Fee (TIMF)